WELLS COUNTY, NORTH DAKOTA STATE LIBRARY COPY







Report of NORTH DAKOTA STATE WATER COMMISSION **State Office Building BISMARCK, NORTH DAKOTA** 58501

GROUND-WATER RESOURCES OF THE CATHAY AREA

WATER CONSERVATION COMMISSINORTH DAKOTA

NORTH DAKOTA GROUND-WATER STUDIES

NO. 80

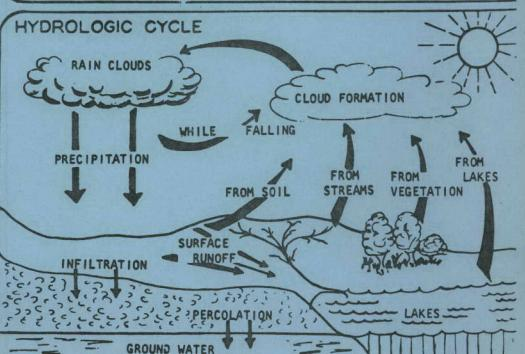
BY

CHARLES E. NAPLIN GROUND-WATER HYDROLOGIST

NORTH DAKOTA STATE WATER COMMISSION **BISMARCK, NORTH DAKOTA**

1975

OFFICE COPY DO NOT REMOVE



DUPLICATE

SWC #743

GROUND-WATER RESOURCES OF THE CATHAY AREA WELLS COUNTY, NORTH DAKOTA

NORTH DAKOTA GROUND-WATER STUDIES NUMBER 80

By Charles E. Naplin Ground-Water Geologist

Published By: North Dakota State Water Commission State Office Building Bismarck, North Dakota 58501

-1974-

CONTENTS

4 15 - ¥							Page
INTRODUCTION		52 3	8	n n K	5 8 8 5		к
Purpose	and scope			• •	• • •		1
Acknowle	dgements					• • • • • •	
Location	and general (features		• •	· · ·		2
Well-num	bering system			•••	• • •	анны. Ангенталы	2
Previous	investigation	ns		• •	• • •		5
PRINCIPLES OF	GROUND WATER	OCCURRI	ENCE .	•••			5
WATER QUALITY		• • •			• • •		7
GROUND WATER	IN THE PREGLA	TAL RO	скя	• •	• · ·		10
Cretaced	ous System				•	• • • • •	-11
Dal	ota Group			• •		• • • • • •	11
Pie	rre Formation		• • • •	• •	• • •	· · · · · ·	11
GROUND WATER	IN THE GLACIA	L DRIFT	• • •	• •	•.•.•	••••	13
Tertiary	System				• • •		16
TII	1 associated	aquifer	5			• • • • • •	16
Cat	hay aquifer .						17
SUMMARY						•••••	21
REFERENCES .				••			54

ī

ILLUSTRATIONS.

Plate 1. Geologic cross-sections of the Cathay area (In pocket)

х ж			Page
Figure	1.	Map of North Dakota showing physiographic provinces and location of Cathay area	3
	2.	Diagram showing well-numbering system	- 4
16	3.	Location of wells, test holes, geologic sections, and related features in the Cathay area	12
	4.	Bedrock contour map of the Cathay area in Wells County	14
	5.	Location and thickness of the Cathay aquifer	18
	6.	Altitudes of water levels in the Cathay aquifer,	10

TABLES

Table	1.	Chemical	analyses	٠	٠	٠	•	•	٠	•	•		•	٠	٠	•			•	24
																	2	1.8		
	2.	Logs of 1	test holes	;			•		•	٠		٠	•	•	•	٠	•		•	25

GROUND-WATER RESOURCES OF THE CATHAY AREA

WELLS COUNTY, NORTH DAKOTA

By:

Charles E. Naplin Ground-Water Geologist

INTRODUCTION

PURPOSE AND SCOPE

On March 29, 1972 the Cathay City Council passed a resolution requesting the North Dakota State Water Commission conduct a ground-water investigation for the city. The State Water Commission approved the study on April 27, 1972 and field work was completed in early October of that year.

The geohydrology of the Cathay area was determined by test drilling, installation of observation wells and collection of water samples for chemical analysis. Data compiled during the field work and from additional sources was evaluated during January and February of 1973.

ACKNOWLEDGEMENTS

The test drilling was accomplished by Lewis Knutson and Wendell Schaan using a hydraulic rotary drilling machine. Field work was under direct supervision of the author. Chemical analyses were performed by Garvin Muri, State Water Commission chemist, at the North Dakota State Laboratories Department in Bismarck. Special acknowledgement is extended to Mayor Harold Lautt for furnishing information concerning shallow wells within the city limits.

LOCATION AND GENERAL FEATURES

The Cathay area is located in east-central Wells County and is within the Drift Prairie division of the Central Lowland physiographic province of North Dakota (fig. 1). Data collected during this study describe a 36square mile area located in a portion of Tp. 147 N., Rs. 68 and 69 W.

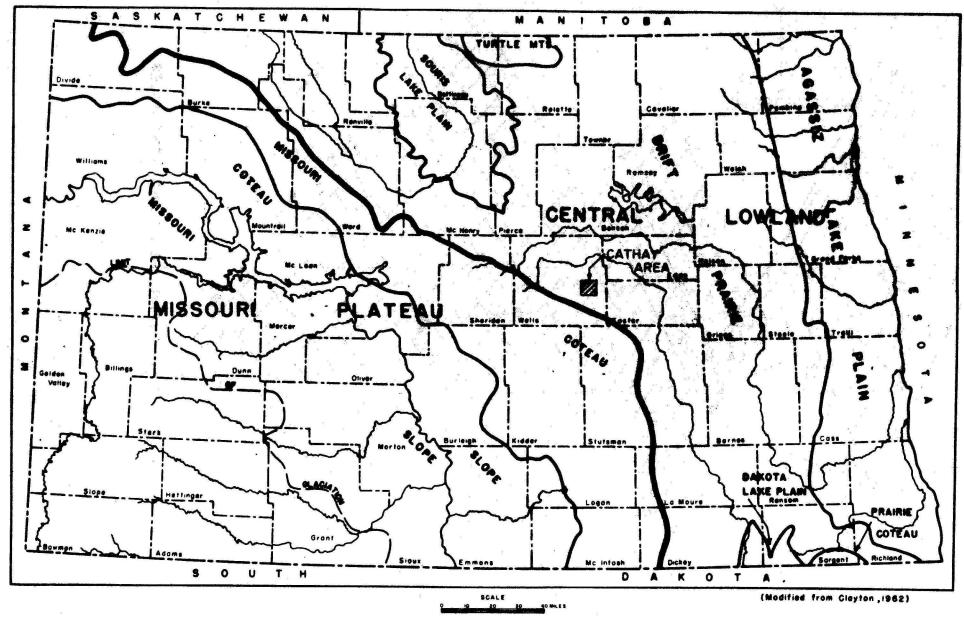
Climatological data based on a 60-year period of record at the National Weather Service station in Fessenden, North Dakota shows the average annual temperature to be 40°F. Average annual precipitation for the same period of record was 17.27 inches (National Weather Service, 1971).

The landscape is characterized by flat to gently rolling topography. Rocky Run and Pipestem Creek are intermittent streams that drain the area from west to east. Potholes and undrained depressions are common. The land surface slopes gently east-northeast, the elevation ranging from 1,560 to 1,634 feet above mean sea level.


Cathay (1970 population 110) is an agricultural community. It is served by the Soo Line Railroad and State Highway 30. The city does not have a municipal water system. Water for drinking and culinary purposes is obtained from shallow wells within the city limits or purchased from local farm residents and hauled into town. Sewage is disposed of through individual septic tanks and drain fields.

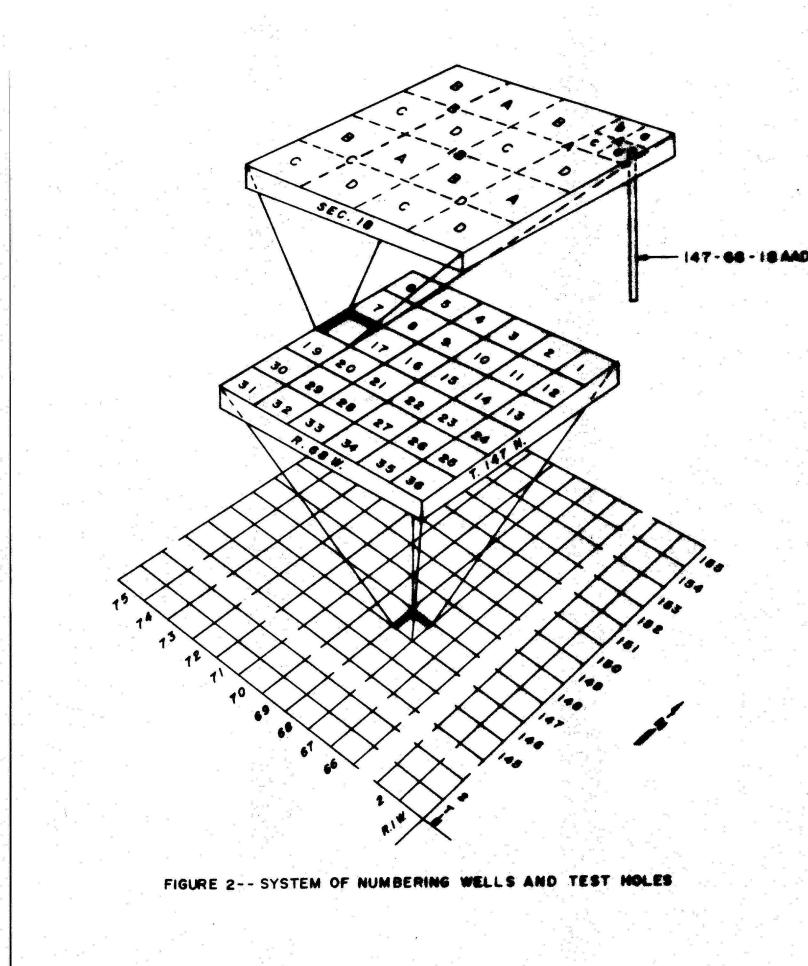
WELL-NUMBERING SYSTEM

Wells and test holes are numbered according to a system based on their location in the public land classification of the United States Bureau of Land Management (fig. 2). The first numeral denotes the township north of a base line, the second numeral denotes the range west of the fifth principal meridian and the third numeral denotes the section in which the well is located. The letters A, B, C and D designate, respectively,



Ś





the northeast, northwest, southwest and southeast quarter section, quarterquarter section, and quarter-quarter-quarter section (10-acre tract). For example, well 147-68-18 AAD is in the SE4NE4NE4 sec. 18, T. 147 N., R. 68 W. Consecutive terminal numerals are added if more than one well is located in a 10-acre tract.

PREVIOUS INVESTIGATIONS

The geology and ground-water resources of Wells County were discussed in general terms by Simpson (1929, p. 262-265). His report includes a well inventory and chemical analyses of selected municipal and private wells.

A ground-water survey of Wells County was initiated in 1964 and completed in 1968. The investigation was a cooperative program between the U. S. Geological Survey, North Dakota State Water Commission, North Dakota Geological Survey, and the Wells County Water Management District. The report, <u>Geology and Ground-Water Resources of Wells County - County Ground-</u> <u>Water Studies 12</u>, consists of Part I - Geology, Part 2 - Basic Data, and Part 3 - Ground-Water Resources. It is a reconnaissance survey of the county's ground-water resources and provides information on geology, geohydrology and water quality.

PRINCIPLES OF GROUND-WATER OCCURRENCE

All ground water of economic importance is derived from precipitation. After the precipitation falls on the earth's surface, part is returned to the atmosphere by evaporation, some runs into streams, and the remainder percolates into the ground. Much of the water that sinks into the ground is held temporarily in the soil and is returned to the atmosphere either by evaporation or by transpiration. The remainder infiltrates downward and becomes ground water.

Ground water moves under the influence of gravity from areas of recharge to areas of discharge. The movement of ground water is generally very slow and may be only a few feet per year. The rate of movement is governed by the permeability of the deposits through which the water moves and by the hydraulic gradient. Gravel and well-sorted medium to coarse sand are usually very permeable. Fine-grained materials such as silt, clay and shale usually have low permeability, and may act as confining barriers that restrict the free movement of ground water into or out of more permeable rocks. A ground-water reservoir that contains enough saturated permeable material to yield water in sufficient quantity to serve as a source of supply is called an aquifer.

Artesian aquifers are confined by relatively impermeable beds. Ground water contained within these aquifers is under pressure due to the weight of water at higher levels of recharge in the aquifer and to the weight of overlying rocks. The water level in a well completed in an artesian aquifer will be higher than the top of the aquifer.

When water in an aquifer is not confined by impermeable material such as clay or shale, it is called a water-table aquifer. The shape of the upper surface of the zone of saturation is called the water table. It is controlled by gravity and topographic relief.

Pumping a well causes its water level to be lowered and the water-level surface surrounding the well will resemble a cone referred to as the cone of depression. Water-level drawdown is the difference between static and pumping levels. The amount of drawdown is controlled by the hydraulic properties of the aquifer, the physical characteristics of the well, and the rate and duration of pumping.

During constant and uniform discharge from a well, the water level declines rapidly at first and continues to decline at a decreasing rate as the cone of depression expands.

WATER QUALITY

All natural water occurring on the earth's surface or underground contains dissolved minerals. Precipitation begins to dissolve mineral matter as it falls to the surface and continues to dissolve minerals as it infiltrates into the ground. Dissolved minerals in ground water vary in type and concentration depending primarily upon the composition and solubility of rocks encountered, the length of time the water is in contact with the rocks, and the amount of carbon dioxide and soil acids in the water. Water that has been underground for a long time or that has travelled a long distance from the recharge area, usually contains more dissolved mineral matter than water that has been underground for only a short time and is withdrawn close to a recharge area.

Dissolved mineral constituents are reported in milligrams per liter (mg/l). A milligram per liter is I thousandth (0.001) of a gram of dissolved material per liter of solution. Hardness is usually reported in milligrams per liter, but may be converted to grains per U. S. gallon (gr/gal) by dividing milligrams per liter by 17.12. The following summary gives the significance of various constituents of water for a domestic or municipal water supply in North Dakota:

Silica (SiO₂)

Silica has no physiological or esthetic significance.

lron (Fe)

Over 0.3 mg/l Iron may cause staining of

laundry and fixtures. Over 0.5 mg/l may be tasted by persons not accustomed to water with a high iron content. Iron removal systems are available.

Manganese (Mn)

Manganese produces black staining when present in amounts exceeding 0.05 mg/1.

Calcium (Ca) and Magnesium (Mg)

Calcium and magnesium are the primary causes of hardness. Over 125 mg/l magnesium may have a laxative effect on persons not accustomed to this type of water.

Sodium (Na)

No physiological or esthetic significance results from sodium except for persons on salt-free diets. It does have an effect on the irrigation usage of water.

Potassium (K)

Small amounts of potassium are essential to plant and animal nutrition. Bicarbonate and Carbonate (HO₃ and CO₃)

These constituents have no definite significance in natural water; there are, however, certain standards to be maintained in water treatment plants. A water with high bicarbonate content will tend to have a flat taste.

Sulfate (SO₄)

The U. S. Public Health Service limit is set at 250 mg/l for sulfate, however, a survey by the North Dakota Department of Health Survey indicates no laxative effect is noticed until sulfates reach 600 mg/l. Sulfate is

classified as follows:

0 to 300 mg/l - low 300 to 700 mg/l - high

over 700 mg/l - very high

Chloride (Cl)

Over 250 mg/l chloride may have a salty taste to persons not accustomed to high concentrations. Humans and animals may adapt to higher concentrations.

Flouride (F)

Flouride helps prevent tooth decay within the limits of 0.9 to 1.5 mg/l in North Dakota. Higher concentration cause mottled teeth.

Nitrate (NO₃)

Over 45 mg/l nitrate can be toxic to infants. Larger concentrations can be tolerated by adults. Nitrate in excess of 200 mg/l may have a deleterious effect on livestock health.

<u>Boron (B)</u>

Boron has no physiological or esthetic significance.

Total Dissolved Solids

A limit of 500 mg/l of total dissolved solids is set by the U. S. Public Health Service, but persons may become accustomed to water containing 2,000 mg/l or more total dissolved solids. They are classified as follows by the North Dakota State Department of Health:

0 to 500 mg/1 - low

500 to 1,400 mg/1 - average

1,400 to 2,500 mg/1 - high

over 2,500 mg/1 - very high

Hardness

Hardness increases soap consumption but can be removed by a watersoftening system. The following is a general hardness scale for North Dakota established by the North Dakota State Department of Health:

0 to 200 mg/l as CaCO₃ - low 200 to 300 mg/l - average 300 to 450 mg/l - high Over 450 mg/l - very high

pН

Should be between 6.0 and 9.0 for domestic consumption.

Percent Sodium and Sodium Adsorption Ration (SAR) indicate the sodium hazard of irrigation water.

<u>Specific Conductance</u> is an electrical indication of total dissolved solids measured in micromhos per centimeter at 25°C. It is used primarily for irrigation analyses.

GROUND WATER IN THE PREGLACIAL ROCKS

The Cathay area is situated on the eastern flank of the Williston Basin and is underlain by approximately 4,000 feet of sedimentary Paleozoic and Mesozoic rocks (Bluemle, et. al., 1967). The rock formations have a regional westerly dip and become thicker toward the northwest. The sediments consist mainly of limestone, dolostone, sandstone and shale. The Cretaceous Pierre Formation directly underlies glacial drift in the Cathay area. Potential bedrock aquifers include the Pierre and certain formations in the underlying Lower Cretaceous Dakota Group, but they are not considered important sources of potable ground water.

CRETACEOUS SYSTEM

Dakota Group

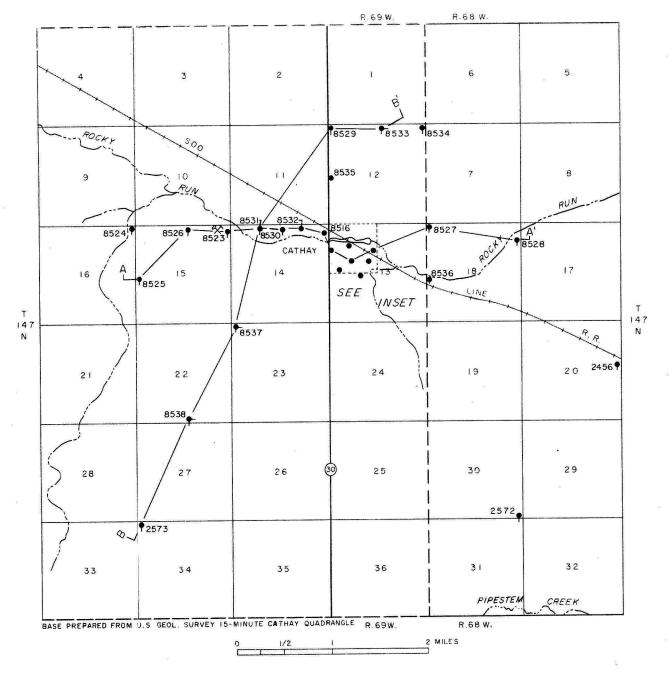
The stratigraphic sequence of rocks comprising the Dakota Group in North Dakota consists of the Lakota, Fuson, Fall River, Skull Creek, Newcastle, and Mowry Formations. Of these, only the Fall River, Lakota, and Mowry Formations are present in the Cathay area (Bluemle, et. al., 1967). The top of the Dakota Group is about 1,800 feet below land surface.

Oil tests indicate the Dakota Group consists of interbedded siltstone, sandstone, limestone, and shale. The sandstone beds have the greatest permeability and are water bearing. Samples indicate they consist of fine- to medium-grained, white, quartzose sandstone. Sandstone may comprise as much as 30 percent of the entire thickness of the Dakota Group. An average cumulative thickness for the Dakota Group at Cathay is about 270 feet (Bluemle, et. al., 1967, p. 3).

Water quality data for the Dakota Group is not available within the Cathay area. However, chemical quality data from wells completed in the Dakota Group in Wells County indicate the water is soft and highly mineralized. It is usually of the sodium sulfate chloride type and is not desirable for domestic use.

Pierre Formation

Test drilling in the Cathay area indicates the Pierre Formation is a dark gray to grayish-black, moderately hard, brittle, noncalcareous shale (fig. 3). The shale has a very low permeability and the movement of ground water is restricted to openings along cleavage planes and poorly developed joint systems in the upper part of the formation. Ground water enters fractures in the Pierre by infiltration through the overlying glacial drift.



EXPLANATION

e ⁸⁵²²	TEST HOLE AND NUMBER
o	DOMESTIC OR STOCK WELL
	GEOLOGIC SECTION
X	GRAVEL PIT

MODIFICATIONS USED WITH ABOVE SYMBOL

O- CHEMICAL ANALYSIS IN TABLE I

Q LOG IN TABLE 2

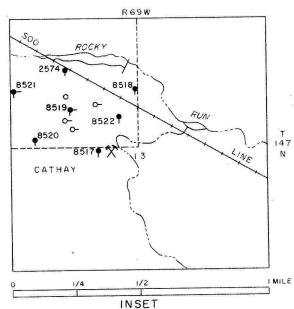


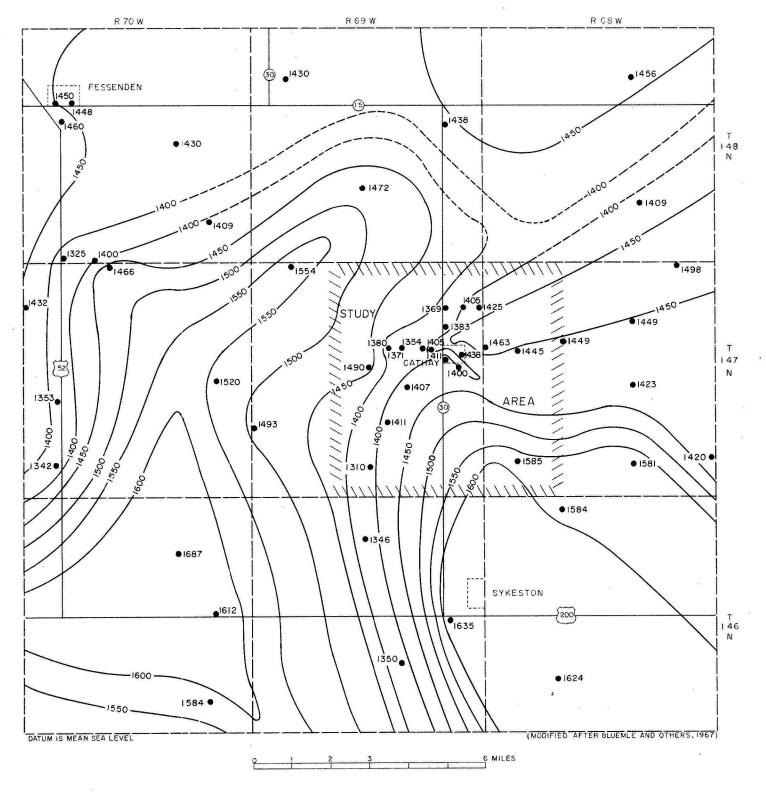
FIGURE 3 -- LOCATION OF WELLS, TEST HOLES, GEOLOGIC SECTIONS,

There are no known water wells tapping the Pierre Formation in the Cathay area. Water quality data from areas where the Pierre has been developed as an aquifer, indicate the shale generally yields water of the sodium chloride sulphate type. Total dissolved solids may exceed 2,000 mg/l.

GROUND WATER IN THE GLACIAL DRIFT

Prior to glaciation, drainage in North Dakota generally flowed northeastward from the south and west and eventually discharged into the Lake Winnipeg-Hudson Bay drainage system. Test drilling during this investigation supports the preglacial drainage hypotheses of previous authors (Bluemle, et. al., 1967, p. 5) who suggest that a major preglacial river valley lies buried beneath glacial drift west of Cathay and Sykeston in Wells County, North Dakota. Figure 4 shows the topography of the bedrock surface underlying a portion of eastern Wells County and indicates a probable course of the preglacial Cannonball River.

During the Pleistocene Epoch continental glaciers advanced southward from Canada and overrode the bedrock surface of Wells County. Glacial ice and debris blocked the drainage to the northeast for a period of time, filling the valley with meltwater, and causing a southeasterly diversion of meltwater parallel to the advancing ice front. Eventually, the ice front stagnated and released its sediment load of glacial debris which accumulated on top of the bedrock surface. Consequently, the preglacial valley was filled with varying amounts of silt, sand, gravel and boulder clay, and later on was mantled with ground moraine.



EXPLANATION

■ SELECTED CONTROL POINT AND BEDROCK SURFACE ELEV.

CONTOUR INTERVAL 50 FEET - - CONTOURS DASHED WHERE INFERRED

FIGURE 4 -- BEDROCK CONTOUR MAP OF THE CATHAY AREA IN WELLS COUNTY

Ground moraine is a glacial landform of low relief and gently rolling topography. It consists primarily of till which is an unsorted mixture of clay, silt, sand, gravel, cobbles and boulders. The deposition of till occurred as glacial debris was let down directly by melting ice with little or no sorting action by water. Drill cuttings of an average section of till in North Dakota reveal that it is usually olive gray in color when encountered below the water table. Above the water table it is yellowishbrown in color indicating that the clay minerals have been oxidized by chemical weathering. Glacial drift ranges in thickness from 12 feet in test hole 2572 (147-68-30 ddd) to 310 feet in test hole 2573 (147-69-34 bbb). It is thickest within the buried river valley. The average thickness of glacial drift penetrated in 24 test holes in the study area is about 170 feet.

Outwash consists of sand and gravel that was washed, sorted and deposited by meltwater streams. Outwash in the Cathay area consists of; (1) surficial gravel deposits along Rocky Run and Pipestem Creeks (2) eskers and linear ice disentegration ridges (3) lenses of sand and gravel within the till and (4) outwash found in the buried preglacial valley.

The most important glacial drift aquifers in the Cathay area are the till-associated sand and gravel deposits and the Cannonball buried outwash, herein called the Cathay aquifer. Most domestic and stock wells are less than 100 feet deep and tap minor till-associated aquifers. There are no known domestic wells completed in the Cathay aquifer.

TERTIARY SYSTEM

Till-associated aquifers

Minor drift aquifers associated with till in the Cathay area consist of small, lenticular deposits of sand and gravel. Most domestic wells are completed in till-associated aquifers at depths less than 100 feet, and yield only a few gallons per minute (gpm). Test drilling defined two horizons within the till which have numerous intervals of sand and gravel associated with them. The two horizons are herein designated as; unit 1 - an upper zone that includes all lenses of sand and gravel within the zone of saturation to a depth of 60 feet, and unit 2 - a lower zone that includes all lenses of sand and gravel from a depth of 90 feet to bedrock. Units 1 and 2 are differentiated only within the city limits where sufficient test hole data is available. Cross-section A-A' indicates the stratigraphic sequence of deposits underlying Cathay (pl. 1).

Materials comprising unit 1 were penetrated in four test holes and ranged in cumulative thickness from 3 feet in test hole 8519 (147-69-13 bca) to 12 feet in test hole 8522 (147-69-13 bdd). Lenses of sand and gravel penetrated in test hole 8522 were encountered from 28-33, 48-53, and 58-60 feet below land surface, respectively. Materials ranged in size from fine-grained sand to gravel with cobbles. Most of the city's shallow wells are completed in this unit. Calcium carbonate hardness ranges from 636 mg/1 (37 gr/gal) to 2,700 mg/1 (158 gr/gal) and dissolved iron and manganese usually exceed recommended limits. Four water samples collected from the city and school wells averaged 1,988 mg/1 dissolved solids.

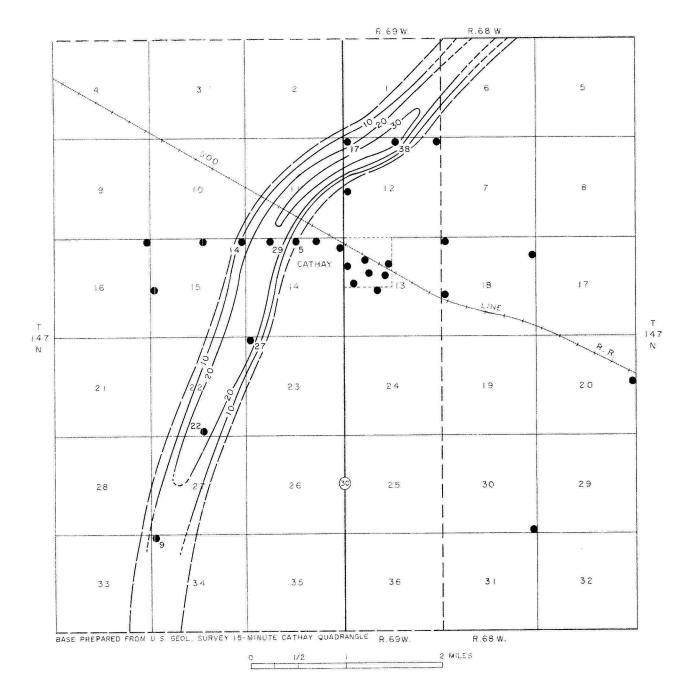
Unit 2 deposits were penetrated in five test holes and ranged in cumulative thickness from 2 feet in test hole 2574 (147-69-13 bbd) to 34 feet in test hole 8519 (147-69-13 bca). Test hole 8519 encountered 34 feet of clean fine-to coarse-grained sand from 94 to 128 feet below land surface. Two small diameter observation wells were completed in unit 2. Water samples from these two wells contain total dissolved solids of 1110 and 1630 mg/l and hardness of 295 mg/l (17 gr/gal) and 639 mg/l (37 gr/gal), respectively. Iron and manganese concentration in both exceed recommended limits.

The till-associated aquifers underlying Cathay are very limited in size and do not extend over an area larger than two or three city blocks. Typically lenses of sand and gravel deposited in conjunction with till have a low degree of hydraulic connection and receive recharge at a very slow rate through the surrounding till. Therefore, these deposits are not capable of large sustained yields.

Cathay aquifer

The most important glacial drift aquifer in the area is the buried outwash deposit located west of Cathay. It is herein called the Cathay aquifer.

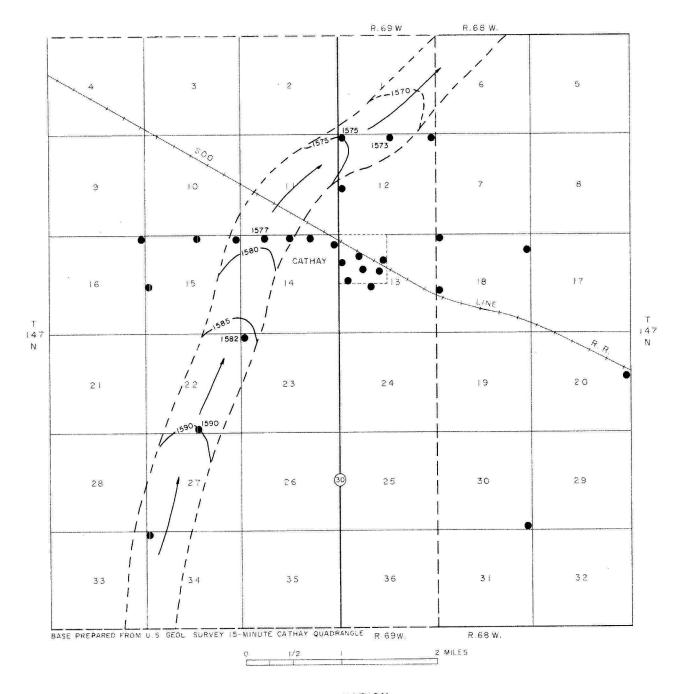
The Cathay aquifer is illustrated on plate 1 and figures 5 and 6. It consists of moderately well-sorted fine sand to coarse gravel and cobbles. Drill samples indicate the sand and gravel is relatively free of clay. However, electric logs show that occasional thin clay layers



EXPLANATION

¹⁴ CONTROL POINT - - NUMBER INDICATES CUMULATIVE THICKNESS OF SAND AND GRAVEL IN FEET CONTOUR INTERVAL IO FEET - - CONTOURS DASHED WHERE INFERRED

FIGURE 5 -- LOCATION AND THICKNESS OF THE CATHAY AQUIFER



EXPLANATION

 CONTROL POINT - - NUMBER IS ALTITUDE OF WATER LEVEL IN FEET ABOVE MEAN SEA LEVEL
 CONTOUR INTERVAL 5 FEET - - CONTOURS DASHED WHERE INFERRED
 ARROWS INDICATE DIRECTION OF GROUND - WATER MOVEMENT

FIGURE 6 -- ALTITUDES OF WATER LEVELS IN THE CATHAY AQUIFER DECEMBER 1972 occur as interbedded material at some locations. Buried outwash partially fills the preglacial channel and may directly overlie the bedrock surface or till (pl. 1). Brownish-colored siliceous rocks comprise about 20 percent of the aquifer material and suggest a possible western source area. Glacially-derived granite, limestone, and dolostone are also present and indicate that meltwaters washed and resorted the outwash when northeastern drainage was dammed by ice.

Eight test holes penetrated the aquifer in the study area. Sand and gravel ranged in thickness from 5 feet in test hole 8530 (147-69-14 abb) to 38 feet in test hole 8533 (147-69-12 abb). Thirty-eight feet of aquifer material was also penetrated in test hole 8533 from 153 to 191 feet below land surface (fig. 5). The average thickness of the Cathay aquifer was determined to be about 20 feet.

The Cathay aquifer is about half a mile in width and underlies an area of about $3\frac{1}{2}$ square miles (fig. 5). It undoubtedly extends into adjacent areas of Wells County but the scope of this investigation did not allow further evaluation. Assuming a porosity of 30 percent for coarse sand and gravel, and average saturated thickness of 20 feet, and an area of $3\frac{1}{2}$ square miles (2,240 acres), the aquifer contains about 13,400 acre-feet of ground water in storage. However, only about 50 percent of the water in storage, or about 6,700 acre-feet would be recoverable by wells. Yields of 250 gpm may be expected from a properly constructed well.

Water in the Cathay aquifer is confined and water levels in the observation wells range in altitude from 1573 to 1590 feet above mean sea level. Figure 6 shows the water-level gradient slopes to the northeast at about 5 feet per mile. Water levels will fluctuate in response to the infiltration of seasonal precipitation.

Five chemical analyses indicated the water is moderately soft sodium chloride bicarbonate type that contains dissolved solids ranging from 1,390 to 1,510 mg/l and averaging 1,444 mg/l. Iron and manganese generally exceed the recommended limits set by the U. S. Public Health Service and the water may require treatment and removal of these constituents. Sodium-adsorption ratios range from 10 to 16 and specific conductances are above 2,300 micromhos. Therefore, the water has a high salinity and sodium hazard and may require special management if used for irrigation.

SUMMARY

This investigation consisted of obtaining and evaluating geohydrologic data within a 36-square mile area of Cathay in Wells County. The area is situated within the Drift Prairie division of the Central Lowland physiographic province of North Dakota. The average annual precipitation is 17.27 inches and the average annual temperature is 40°F. Rocky Run and Pipestem Creek drain the area.

Greater than 4,000 feet of westward-dipping siltstone, sandstone, limestone and shale underlie the glacial drift. The pre-Cretaceous rocks contain water that is very highly mineralized and generally not desirable.

Water from sandstones of the Dakota Group is soft, high in dissolved solids and sodium. Dark-gray shale of the Pierre Formation directly underlies the glacial drift but is not a good aquifer because of low permeability and poor water quality.

Glacial drift in the Cathay area consists mostly of ground moraine. Till is the primary glacial material while outwash sand and gravel deposits occur as secondary constituents. Several minor glacial drift aquifers are associated with till in the area. Test drilling indicates two zones of lenticular sand and gravel deposits underlie the city of Cathay. Public and private wells are completed in sand and gravel lenses of the upper zone. Both the upper and lower zones are small in areal extent and very discontinuous. Water in the till-associated aquifers is of the calcium sulfate bicarbonate type, very high in hardness and usually contain excessive dissolved iron and manganese. The till-associated aquifers are not capable of providing an adequate water supply for the city.

A significant buried outwash deposit exists about three quarters of a mile west of the city. This deposit, herein referred to as the Cathay aquifer, is located in a preglacial buried valley. Eight test holes penetrated the aquifer and indications are that it is about onehalf mile in width and underlies an area of about 3½ square miles within the study area. Sand and gravel that constitute the aquifer average 20 feet in thickness. The thickest intervals of sand and gravel were penetrated in test holes 8531 (147-69-14 bab) and 8533 (147-69-12 abb) located

three quarters of a mile west and one mile north of the city, respectively. Chemical analyses of water from the Cathay aquifer indicate a sodium chloride bicarbonate type with an average dissolved solids content of about 1,440 mg/l. Relatively high sodium adsorption ratios and specific conductivities indicate the water has a salinity hazard for irrigation purposes.

The Cathay aquifer appears to have good hydraulic continuity and the aquifer materials are highly permeable. Interpretation of data obtained during the course of this study indicates the Cathay aquifer can be a reliable source of water supply for the city.

AQUIFERS Owner or designation	Location	Depth of well (feet)	Temp(¶F)	Date of collection	(SiO ₂)	(Fe)	(Mn)	(C a)	(Mg)	(Na)	(K)	(нсо _з)	(င၀ဒ္)	(SO4)	(C1)	(F)	(NO3)	(B)	Total dissolved solids		hardness Noncarbonate	Percent sodium	SAR	Specific conductance	рН
TILL - ASSOCIATI	ED AQUIFERS			· · · · · · · · · · · · · · · · · · ·	-	•	h		L		L		L]			L	L	L,	<u> </u>	us cuco 3	Moncorbondie			<u> </u>	
City of Cathay #1	147-69-13 bca	35	46	10-5-72	24	0.94	1.50	178	47	101	8.7	611	0	329	35	0.2	20	0.17	1020	676	T			1	
Test hole 8519	147-69-13 bca2	123	46	10-3-72	28	1.20	1.70	163	56	324	14	599	0	612	197	0.1		0.17	1630	636	135	25	1.7	1520	7.8
Test hole 8521	147-69-13 bcb	123	45	10-4-72	28	1.70	0.76	71	29	291	12	606	0	203						039	148	52	5.6	2510	7.6
City of Cathay #2	147-69-13 bcd	30	44		23		0.44		63	33	6.2	469	0	203	170	0.3		0.49	1110	295	0	67	7.4	1780	8.1
School well	147-69-13 bcda	70	47	10-5-72	25		1.90		93	156	13	579	-		51	0.2	3.9	0	882	655	260	10	0.6	1290	7.8
City of Cathay #3	147-69-13bdb	37	46	7-21-65	24	1.80		-	277		-		0	769	135	0.2	5.9	0.30	1760	1060	585	24	2.1	2340	7.7
				1 21 00		1.00		020	211	220	18	362	0	2300	336	0.8	3.5	0.20	4290	2700	2410	15	1.8	4220	7.6
CATHAY AQUIFE	ER	l			Ļ								-										-		
Test hole 8533	147-69-12 abb	173	45	10-10-72	26	1.30	0.49	54	11	485	9.0	707	0	240	290	0.4	10	0.82	1440	179	0	85			1
Test hole 8529	147-69-12 bbb	223	45	10-9-72	26	0.04	0.41	37	19	518	8.6	872	0	51			0.4	1.70	1420			-	16	2390	8.1
Test hole 8531	147-69-14 bob	153	46	10-9-72	27	.0.22	0.39	54	13		9.4	683	0	140			0.2	1.20	1390	169	0	86	17	2460	8.2
Test hole 8538	147-69-22 dcc	173	45	10-11-72	25	1.40	0.66	78	32	428	12	586	0	364				0.94			<u>°</u>	83	14	2340	8.0
Test hole 8537	147-69-23 bbb	193	45	10-11-72	26	0.22		52	17	529	11	832	6	158			4.7 0.2		1460	326	0	73	10	2440	7.7
													-		334	0.5	0.2	1.90	1510	198	0	84	16	2600	8.3
SURFACE WATER																	••• ••••••							Υ.	
	147-69-14 aad	-	48	10-2-72	16	0.68	0.20	21	30	5 32	15	191	0	88	5.6	0.1	14	0	354	175		<u> </u>			,
								+					-							113	19	26	<u>L.I</u>	518	7.0
• · · · · · · · · · · · · · · · · · · ·			k.				·		l,	1				L	I			المستعد				<u>L</u>			L

TABLE I -- CHEMICAL ANALYSES (Analytical results are in milligrams per liter except where indicated)

T

Table 2 - Logs of Test Holes

The following test hole logs are a summary of data from driller's logs, geologist's sample descriptions and resistivity and spontaneous potential electric logs.

Grain-size classification is C. K. Wentworth's scale from Pettijohn (1957). Color descriptions are of wet samples and are based upon color standards of the National Research Council (Goddard and others, 1948).

Test holes are called observation wells when they have been completed with 14-inch diameter plastic casing. Well depths, screened aquifer intervals and water levels are so designated. Water levels are in feet below land surface.

Explanation of Lithologic Symbols

Sand and Gravel



Till



Silty Clay

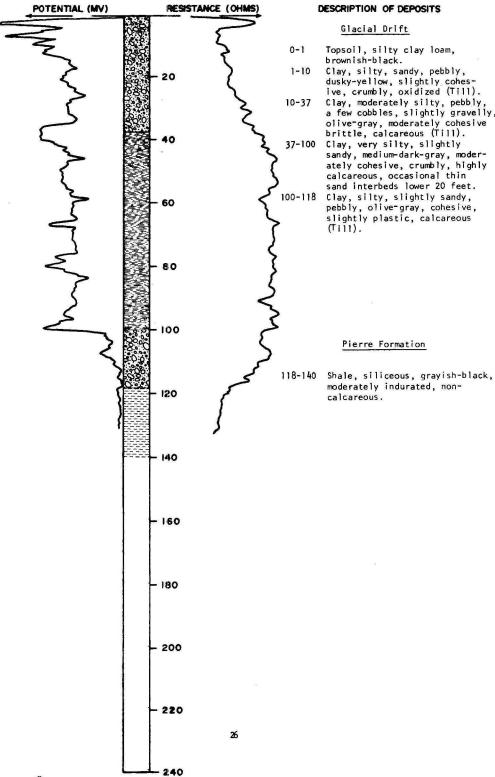


Shale

LOCATION: 147-68-18aad

.

ELEVATION: 1563 (FT, MSL)



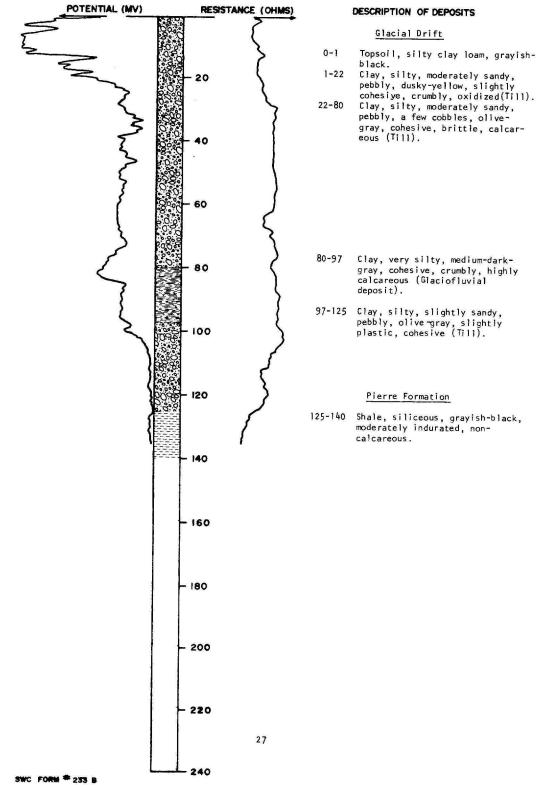
DATE DRILLED: 10-5-72

DEPTH: 140 (FT)

Topsoil, silty clay loam, brownish-black. Clay, silty, sandy, pebbly, dusky-yellow, slightly cohes-ive, crumbly, oxidized (Till). Clay, moderately silty, pebbly, a few cobbles, slightly gravelly, olive-gray, moderately cohesive brittle, calcareous (Till). 37-100 Clay, very silty, slightly sandy, medium-dark-gray, moderately cohesive, crumbly, highly calcareous, occasional thin sand interbeds lower 20 feet. 100-118 Clay, silty, slightly sandy, pebbly, olive-gray, cohesive, slightly plastic, calcareous (Till).

LOCATION: 147-68-18666

ELEVATION: 1588 (FT, MSL)



DATE DRILLED: 10-5-72

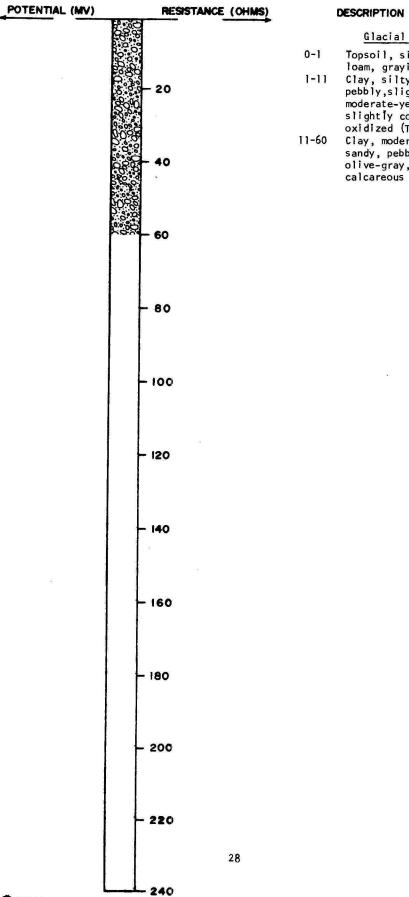
DEPTH: 140 (FT)

- Topsoil, silty clay loam, grayish-
- gray, cohesive, brittle, calcar-eous (Till).

- gray, cohesive, crumbly, highly calcareous (Glaciofluvia)
- 125-140 Shale, siliceous, grayish-black, moderately indurated, non-

LOCATION: 147-68-18cbb

ELEVATION: 1560 (FT, MSL)



DATE DRILLED: 10-10-72

DEPTH: 60 (FT)

DESCRIPTION OF DEPOSITS

Glacial Drift


0-1	Topsoil, silty, pebbly clay loam, grayish-black.
1-11	Clay, silty, moderately sandy, pebbly,slightly gravelly, moderate-yellowish-brown, slightly cohesive, crumbly, oxidized (Till).
11-60	Clay, moderately silty, slightly sandy, pebbly, a few cobbles, olive-gray, cohesive, brittle, calcareous (Till).

LOCATION: 147-68-20add

ELEVATION: 1580 (FT, MSL)

DATE DRILLED:

DEPTH: 220 (FT)



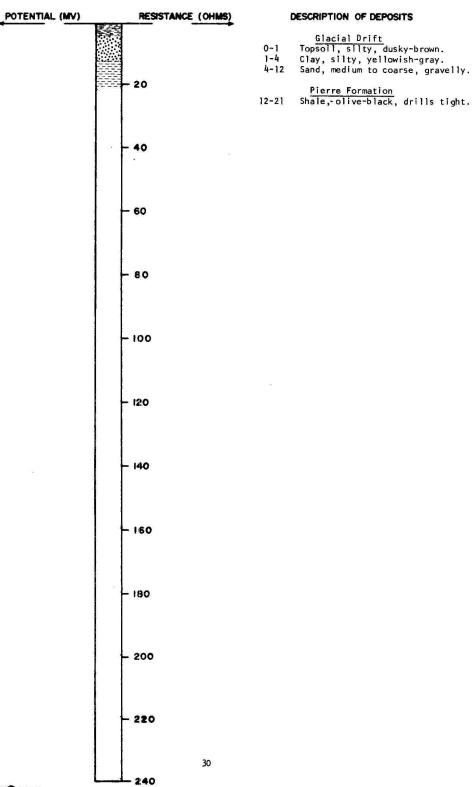
SWC FORM # 235 B

LOCATION: 147-68-30ddd

ELEVATION: 1597 (FT, MSL)

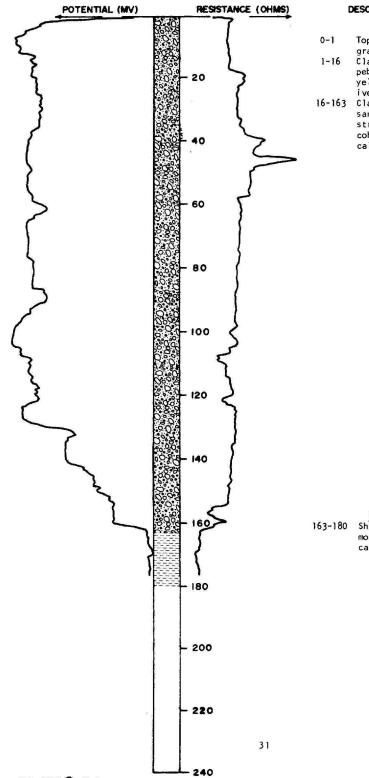
DATE DRILLED:

DEPTH: 21 (FT)



```
. CATION: 147-69-12aaa
```

ELEVATION: 1588 (FT, MSL)



DATE DRILLED: 10-10-72

DEPTH: 180 (FT)

DESCRIPTION OF DEPOSITS


- Glacial Drift 0-1 Topsoil, silty clay loam, grayish-black. 1-16 Clay, silty, moderately sandy, pebbly, gravelly, moderate-yellowish-brown, slightly cohes-ive, crumbly, oxidized (Till). 16-163 Clay, moderately silty, slightly sandy, pebbly, a few thin gravel stringers, cobbles, olive-gray, cohesive, slightly plastic, calcareous (Till).

Pierre Formation 163-180 Shale, siliceous, grayish-black, moderately indurated, non-calcareous.

LOCATION: 147-69-12abb

ELEVATION: 1596

(FT, MSL)



DATE DRILLED: 10-9-72

DEPTH: 220 (FT)

DESCRIPTION OF DEPOSITS

Glacial Drift

Topsoil, silty loam, grayish-Clay, silty, moderately sandy, gravelly, moderate-yellowishbrown, slightly cohesive, crumbly, oxidized (Till). Sand, silty, some clay, fine-to very coarse-grained, fair sorting, subrounded, lignitic, oxidized. Clay, moderately silty, slightly sandy, pebbly, a few cobbles, olive-gray, cohesive, brittle, calcareous (Till). Gravel, sandy, poorly sorted, subangular, loose. Clay, slightly sandy, pebbly, olive-gray, cohesive, sticky calcareous (țill).

- 153-191 Gravel, about 40 percent fine- to coarse-grained sand, some cobblesized material, subangular to rounded, fair sorting, approx-imately 30 percent buff to tan carbonates, 10 percent granitics, 25 percent dark shale, 20 percent brownish western silicates, 15 percent siltstone and sandstone, taking water, clean.
- Pierre Formation 191-220 Shale, siliceous, grayish-black. moderately indurated, noncalcareous.

Observation Well Depth 173 feet Screened interval 167-173 feet Water level 22.60 feet December 18, 1972

LOCATION: 147-69-12bbb

ELEVATION: 1597 (FT, MSL)

POTENTIAL (MV) RESISTANCE (OHMS) DESCRIPTION OF DEPOSITS Glacial Drift Topsoil, silty clay loam, grayish-black. 0-1 1-21 20 brown, slightly cohesive, crumbly, oxidized (Till). 21-46 MNNN 40 46-56 56-60 60 60-112 erately cohesive, slightly 80 100 (Till). 120 MMM Mi 140 220-228 fine to coarse, cobbles, 160 Pierre Formation careous. 180 Observation Well Depth 223 feet Screened interval 217-223 feet Water level 22.40 feet December 18, 1972 200 220 33

240


DATE DRILLED: 10-5-72

DEPTH: 240 (FT)

Clay, silty, moderately sandy, pebbly, moderate-yellowish-Clay, slightly sandy, pebbly, olive-gray, a few cobbles, slightly plastic, brittle, calcareous (Till). Sand, slightly clayey, slightly gravelly, fine- to very coarsegrained, subangular to subrounded, fair to good sorting, clean. Clay, very silty, medium dark-gray, slightly cohesive, slightly plastic, crumbly, highly calcar-eous (Glaciofluvial deposit). Clay, moderately silty, slightly sandy, pebbly, olive-gray, modplastic, calcareous (Till). 112-160 Clay, very silty, medium-darkgray, cohesive, moderately plastic, sticky, highly cal-careous, (Glaciofluvial deposit). ' 160-211 Clay, moderately silty, slightly sandy, pebbly, a few cobbles, olive-gray, moderately cohesive, slightly plastic, calcareous 211-220 Sand, about 30 percent fine to medium gravel, fine- to very coarse-grained, predominantly coarse to very coarse, subangular to subrounded, fair sorting, clean. Gravel, about 40 percent sand, angular to subrounded, approximately 25 percent dark gray shale, 40 percent buff to tan carbonates, 15 percent granitics, 20 percent brownish western silicates, taking water, clean. 228-240 Shale, siliceous, grayish-black, moderately indurated, non-cal-

LOCATION: 147-69-12cbb

ELEVATION: 1582 (FT, MSL)



DATE DRILLED: 10-10-72

DEPTH: 220 (FT)

DESCRIPTION OF DEPOSITS

<u>Glacial Drift</u> Topsoil, silty clay loam, grayishblack. Clay, silty, moderately sandy, gravelly, moderate-yellowish-brown, slightly cohesive, crumbly, oxidized (Till). Clay, moderately silty, slightly sandy, a few gravel layers, olive-gray, cohesive, (Till). Sand, fine- to very coarse-grained subangular to subrounded, clean. Clay, sandy, pebbly, gravel layers olive-gray, moderately cohesive, slightly plastic, calcareous

50-199 Clay, silty, slightly sandy, pebbly, a few cobbles, olive-gray, cohesive, brittle, calcar-eous (Till).

LOCATION: 147-69-13bbd

ELEVATION: 1580 (FT, MSL)

DATE DRILLED:

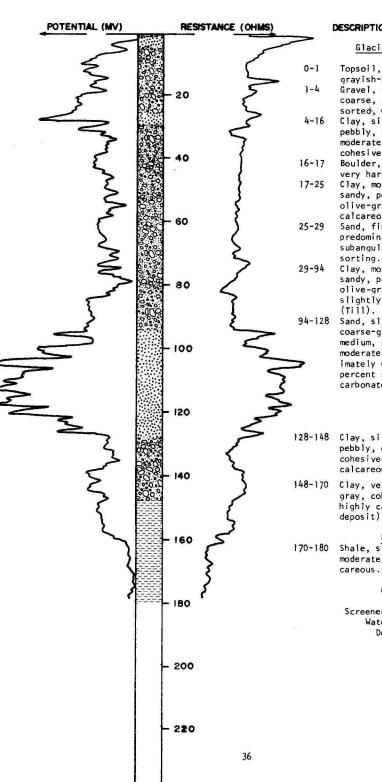
DEPTH: 158 (FT)

POTENTIAL (MV) RESISTANCE (OHMS) DESCRIPTION OF DEPOSITS <u>Glacial Drift</u> Topsoil, silty, black. Clay, silty, dusky-yellow, oxidized (Till). Clay, silty, olive-gray (Till). 0-1 1-23 23-40 20 Sand, medium to coarse, clayey, consists of shale particles. 40-51 لأعشر 40 51-78 Silt, sandy, olive-gray, drills tight (Glaciofluvial sediment). 60 Clay, olive_gray, very compact drills tight (Glaciofluvial sediment). 78-86 - 80 86-123 Clay, silty, olive-gray (Till). U. - 100 0000 0000 0000 0000 120 123-125 Sand, coarse, gravelly. 125-133 Clay, silty to gravelly, olive gray (Till). Pierre Formation 133-158 Shale, olive-black. - 140 160 180 - 200 - 220 35

- 240

LOCATION: 147-69-13bca

ELEVATION: 1578 (FT, MSL)



- 240

DATE DRILLED: 10-3-72

DEPTH: 180 (FT)

DESCRIPTION OF DEPOSITS


Glacial Drift

C.	Topsoil, silty clay loam,
ŧ	grayish-black. Gravel, clayey, sandy, fine to
	coarse, subangular, poorly sorted, well oxidized.
6	Clay, silty, moderately sandy, pebbly, slightly gravelly,
	moderate-yellowish-brown, slightly cohesive, crumbly, oxidized (Till)
7	Boulder, granite, greenish-black, very hard.
25	Clay, moderately silty, slightly
	sandy, pebbly, slightly gravelly, olive-gray, cohesive, crumbly,
	calcareous (Till).
9	Sand, fine- to very coarse-grained predominantly medium to coarse,
	subangular to rounded, fair
	sorting.
14	Clay, moderately silty, slightly
	sandy, pebbly, a few cobbles, olive-gray, moderately cohesive,
	slightly plastic, calcareous (Till).
28	Sand, slightly clayey, fine- to
	coarse-grained, predominantly
	medium, subangular to rounded,
	moderately well-sorted, approx-
	imately 60 percent quartz, 30 percent shale, 10 percent
	carbonates, clean-looking.
	carbonates, crean-rooking.
48	Clay, silty, slightly sandy,
	pebbly, olive-gray, moderately
	cohesive, slightly plastic,
	calcareous (Till).
70	Clay, very silty, medium-dark-
	gray, cohesive, brittle, crumbly,
	highly calcareous (Glaciofluvial deposit).
	deposit/.
0.0	Pierre Formation
80	Shale, siliceous, grayish-black, moderately indurated, non-cal-
	careous.

Observation Well Depth 123 feet Screened interval 117–123 feet Water level 18.30 feet December 18, 1972

LOCATION: 147-69-13bcb

ELEVATION: 1580 (FT, MSL) DATE DRILLED: 10-3-72 DEPTH: 160 (FT)




LOCATION: 147-69-13bcc

ELEVATION: 1583 (FT, MSL)

DATE DRILLED: 10-3-72

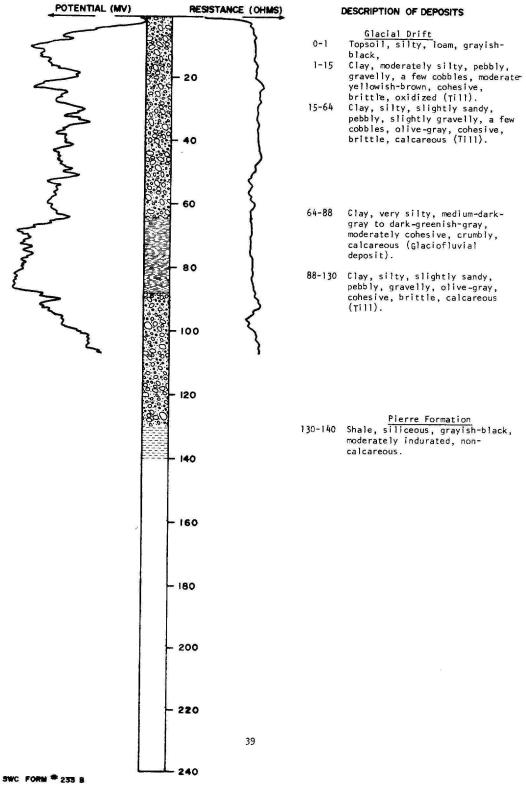
DEPTH: 180 (FT)



LOCATION: 147-69-13bda

ELEVATION: 140 (FT, MSL)





DATE DRILLED: 10-2-72 DEPTH: 140

(FT)

LOCATION: 147-69-13bdd

ELEVATION: 1578 (FT, MSL)

POTENTIAL (MV)	1	RESISTANCE (OHMS)
	000 000 000	20
	- - -	40
		60
	0000 0000 0000	
		8:0
		100
	0008 0000 0000	
		120
	0.00 0.00 0.00	140
	0.00	
	0.08	160
		80
		200
		220
		40
W ⁴⁰ 233 B		240

DATE DRILLED: 10-3-72

DEPTH: 160 (FT)


DESCRIPTION OF DEPOSITS

	Glacial Drift
0-1	Topsoil, silty, pebbly clay
	loam, gravish-black,
1-18	Clay, silty, sandy, pebbly,
	Clay, silty, sandy, pebbly, moderate-yellowish-brown,
	slightly cohesive, crumbly,
	oxidized (Till).
18-28	Clay, slightly sandy, pebbly,
	gravelly, olive-gray, cohesive,
	slightly plastic, calcareous
	(Till).
28-33	Gravel, slightly sandy, fine
	to coarse, cobbles, angular to
	rounded, poorly sorted, loose,
	predominantly carbonates, caving
	badly.
33-48	Clay, silty, slightly sandy,
	pebbly, a few cobbles, olive-
	gray, cohesive, slightly plastic,
	calcareous (Till).
48-53	Sand, fine- to coarse-grained,
	subangular to rounded, fair
	sorting.
53-58	Clay, sandy, moderately silty,
	pebbly, olive-gray, cohesive,
	slightly plastic, calcareous
	(Till).
58-60	Sand, slightly clayey, fine- to
	coarse-grained, subangular to
	rounded, fair sorting.
60-80	Clay, silty, slightly sandy,
	pebbly, olive-gray, cohesive,
	brittle, calcareous (Till).
80-88	Sand, clayey, fine- to medium-
	grained, subrounded, moderately
	well-sorted, dirty.
88-160	Clay, moderately silty, slightly
20 835	sandy, pebbly, gravelly, olive-
	gray, cohesive, slightly plastic,
	calcareous (Till).

LOCATION: 147-69-13cab

ELEVATION: 1580 (FT, MSL) DATE DRILLED: 10-2-72

DEPTH: 200 (FT)



LOCATION: 147-69-14aaa

ELEVATION: 1575 (FT, MSL)

DATE DRILLED: 10-2-72

DEPTH: 140 (FT)

DESCRIPTION OF DEPOSITS

POTENTIAL (MV) RESISTANCE (OHMS) Glacial Drift Monorman Topsoil, silty, pebbly, clay loam, grayish-black. 0-1 1-12 Clay, moderately silty, pebbly, 20 slightly gravelly, moderateyellowish-brown, cohesive, brittle, oxidized (Till). Clay, moderately silty, sandy, pebbly, slightly gravelly, olive-gray, moderately cohesive, 12-40 40 crumbly, calcareous (Till). 40-44 Clay, very silty, medium-darkgray to dark-greenish-gray, very cohesive, plastic, calcar-eous (Glaciofluvial deposit). 44-118 Clay, silty, slightly sandy, 60 pebbly, a few cobbles, olivegray, moderately cohesive, slightly plastic, calcareous (Till). 80 100 Pierre Formation 118-140 Shale, siliceous, grayish-black to black, moderately indurated, non-calcareous, brittle. 120 - 140 - 160 - 180 - 200 220 42

240

RESISTANCE (OHMS)

```
LOCATION: 147-69-14aba
```

ELEVATION: 1582 (FT, MSL)

POTENTIAL (MV)

.

DATE DRILLED: 10-9-72

DEPTH: 200 (FT)

DESCRIPTION OF DEPOSITS

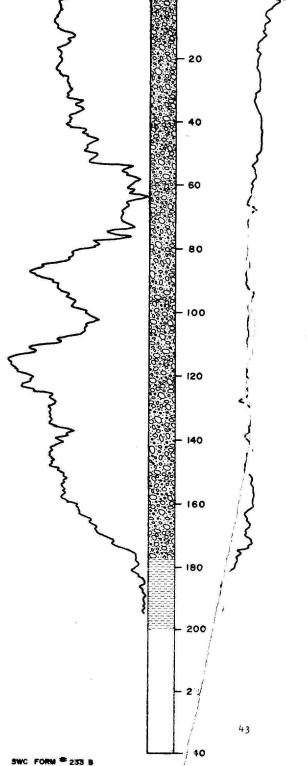
Glacial Drift

- 0-1 Topsoil, silty clay loam, grayish-black.
 1-13 Clay, silty, moderately sandy, gravelly, moderate-yellowish-brown, slightly cohesive, crumbly, oxidized (Till).
 13-112 Clay, moderately silty, slightly sandy, pebbly, a few cobbles, olive-gray, cohesive, moderately plastic, calcareous (Till).

112-i77 Clay, very silty, pebbly, medium-dark-gray, cohesive, sticky, calcareous (Till).

Pierre Formation

177-200 Shale, siliceous, grayish-black, moderately indurated, noncalcareous.




LOCATION: 147-69-14abb

DATE DRILLED: 10-6-72

DEPTH: 240 (FT)

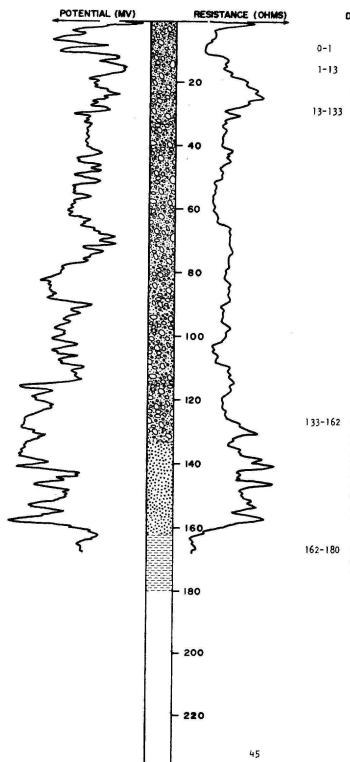
ELEVATION: 1582 (FT, MSL)



SWC FORM # 233 8

LOCATION: 147-69-14bab

ELEVATION: 1582 (FT, MSL)



- 240

DATE DRILLED: 10-9-72

DEPTH: 180 (FT)

DESCRIPTION OF DEPOSITS

- Glacial Drift Topsoil, silty loam, grayish-
- black.
- black.
 1-13 Clay, silty, moderately sandy, gravelly, moderate-yellowish-brown, slightly cohesive, crumbly, oxidized (Till).
 13-133 Clay, silty, slightly sandy, pebbly, a few cobbles, olive-gray, cohesive, slightly plastic, calcareous (Till).

133-162 Gravel, a few clay layers, about 30-40 percent sand, cobbles, subangular to well rounded, fair sorting, approximately 30 percent buff to tan carbonates, 25 per-cent dark gray shale, 15 percent granitics, 20 percent brownish western silicates, and 10 percent siltstone and sandstone, taking water.

Pierre Formation 162-180 Shale, siliceous, grayish-black, moderately indurated, noncalcareous.

> Observation Well Depth 153 feet Screened interval 147-153 feet Water level 5.64 feet December 18, 1972

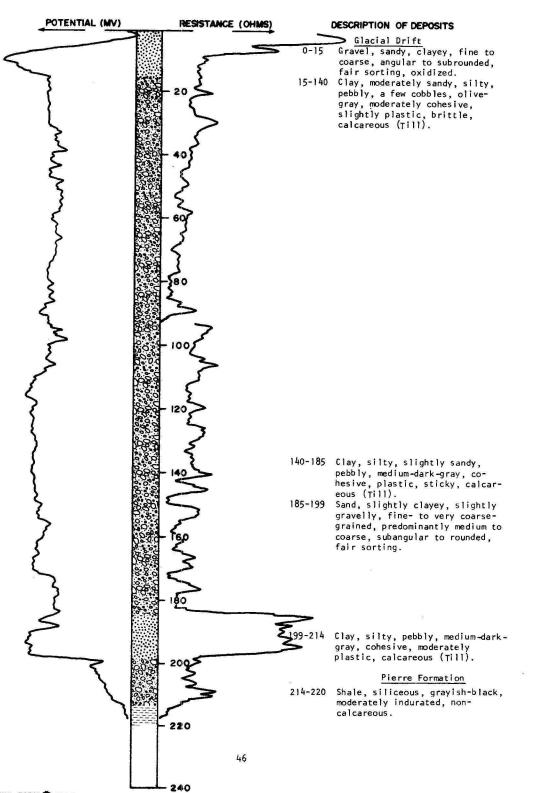
,

DATE DRILLED: 10-4-72

DEPTH: 220 (FT)

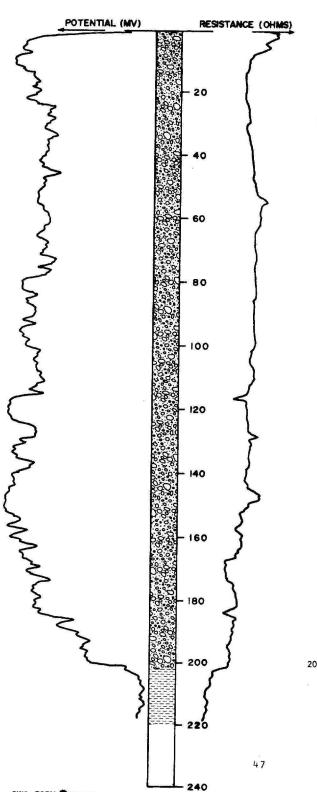
LOCATION: 147-69-15aaa

ELEVATION: 1585 (FT, MSL)



LOCATION: 147-69-15abb

ELEVATION: 1582 (FT, MSL)



DATE DRILLED: 10-4-72

DEPTH: 220 (FT)

DESCRIPTION OF DEPOSITS


- 0-1
- Glacial Drift Topsoil, silty clay loam, grayish-black. Clay, silty, moderately sandy, pebbly, moderate-yellowish-brown, slightly cohesive, crumbly, oxidized (Till). 1-10
- 10-202 Clay, silty, sandy, pebbly, a few cobbles, olive-gray, cohesive, slightly plastic (Till).

Pierre Formation 202-220 Shale, siliceous, grayish-black, moderately indurated, noncalcareous.

.

LOCATION: 147-69-15cbb

ELEVATION: 1602 (FT, MSL)



DATE DRILLED: 10-4-72

DEPTH: 140 (FT)

Topsoil, silty clay loam, grayish-Clay, silty, moderately sandy, cobbles, boulders, moderate-yellowish-brown, slightly cohesive, crumbly; oxidized (Till). Clay, slightly sandy, pebbly, a few cobbles, olive-gray, moderately cohesive, crumbly, coleareous cohesive, crumbly, calcareous Gravel, sandy, fine to coarse, subangular, poorly sorted. Clay, silty, slightly sandy, pebbly, a few cobbles, olivegray, cohesive, brittle, calcar-eous (Till).

Gravel, sandy, fine to medium, angular to subrounded, poorly

- Pierre Formation 112-140 Shale, siliceous, grayish-black, moderately indurated, non-

LOCATION: 147-69-16aaa

ELEVATION: 1594 (FT, MSL)

POTENTIAL (MV) RESISTANCE (OHMS) 0-1 black. - 20 40 - 60 - 80 - 100 - 120 - 140 - 160 - 180 - 200 - 220 49 - 240

DATE DRILLED: 10-4-72

DEPTH: 60 (FT)


DESCRIPTION OF DEPOSITS

Glacial Drift Topsoil, silty clay loam, grayishblack.
1-15 Clay, silty, moderately sandy, pebbly, gravelly, moderate-yellowish-brown, slightly cohesive, crumbly, oxidized(Till).
15-36 Clay, moderately silty, slightly sandy, pebbly, a few cobbles, olive-gray, slightly cohesive, crumbly, oxidized (Till).
36-60 Cobbles, boulders, gravelly, very clayey, poorly sorted, caving badly.

DATE DRILLED: 10-11-72

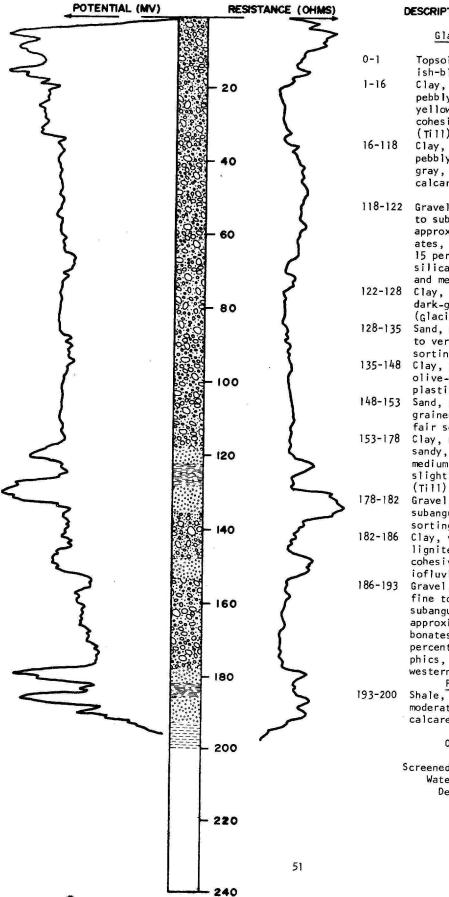
LOCATION: 147-69-22dcc

ELEVATION: 1606 (FT, MSL) DEPTH: 200 (FT)



LOCATION: 147-69-23bbb

ELEVATION: 1600 (FT, MSL)



DATE DRILLED: 10-10-72

DEPTH: 200 (FT)

DESCRIPTION OF DEPOSITS

Glacial Drift

- Topsoil, silty clay loam, grayish-black.
- 16 Clay, silty, moderately sandy, pebbly, gravelly, moderateyellowish-brown, slightly cohesive, crumbly, oxidized (Till).
- 6-118 Clay, silty, slightly sandy, pebbly, a few cobbles, olivegray, cohesive, slightly plastic, calcareous (Ţill).
- 118-122 Gravel, fine to coarse, angular to subrounded, poorly sorted, approximately 40 percent carbonates, 25 percent dark gray shale, 15 percent brownish western silicates, 20 percent granitics and metamorphics.
- 122-128 Clay, very silty, sandy, mediumdark-gray, cohesive, plastic (Glaciofluvial deposit).
- 128-135 Sand, slightly gravelly, medium to very coarse-grained, fair sorting, lignitic.
 - 5-148 Clay, pebbly, a few cobbles, olive-gray, cohesive, slightly plastic, calcareous (Till).
- 148-153 Sand, medium- to very coarsegrained, subangular to rounded, fair sorting, clean.
- 153-178 Clay, moderately silty, slightly sandy, pebbly, a few cobbles, medium-dark-gray, cohesive, slightly plastic, calcareous (Till).
- 178-182 Gravel, sandy, fine to coarse, subangular to rounded, fair sorting.
- 182-186 Clay, very silty, sandy, a few lignite chips, medium-dark-gray, cohesive, plastic, sticky (Glaciofluvial deposit).
 186-193 Gravel, about 40 percent sand,
 - fine to medium, fair sorting, subangular to well-rounded, approximately 40 percent carbonates, 30 percent shale, 20 percent granitics and metamorphics, 10 percent brownish western silicates, taking water. <u>Pierre Formation</u>
 - -200 Shale, siliceous, grayish-black, moderately indurated, noncalcareous.

Observation Well Depth 193 feet Screened Interval 187-193 feet Water level 10.55 feet December 18, 1972

DATE DRILLED:

LOCATION: 147-69-34bbb

ELEVATION: 1620 (FT, MSL)

DEPTH: 336 (FT)

POTENTIAL (MV) RESISTANCE (OHMS) DESCRIPTION OF DEPOSITS 8°00 Glacial Drift Topsoil, silty, black. Clay, silty, dusky-yellow, oxidized (Till), Sand, medium to coarse, gravelly, oxidized 0-1 1-5 20 5-12 12-18 Clay, silty, dusky-yellow (Till). 18-166 Clay, silty, olive-gray,(Till). 40 60. 60 - 80 3 100 000 120 000 - 140 900° - 160 180 ŝ Clay, olive-gray, with sand and gravel layers (Till). Clay, silty, olive-gray (Till). Sand, coarse to very coarse, 166-180 180-225 0.00 225-234 - 200 clayey. Clay, silty, olive-gray (Till). 234-241 200 95 - 220

52

SWC FORM # 238 B

- 240


TEST HOLE 2573 (Cont.)

LOCATION: 147-69-34bbb

ELEVATION: 1620 (FT, MSL)

DATE DRILLED:

DEPTH: 336 (FT)



REFERENCES

- Armstrong, C. A., 1971, Ground-water resources of Burke and Mountrail Counties: part 3, and North Dakota State Water Comm. County Ground Water Studies 14, 86 p.
- Bluemle, John P., and others, 1967, Geology and ground-water resources of Wells County, part 1, Geology: North Dakota State Water Comm. County Ground Water Studies 12, 39 p.
- Burturla, Frank Jr., 1968, Geology and ground-water resources of Wells County, part 2, Ground Water Basic Data: North Dakota State Water Comm. County Ground Water Studies 12, 118 p.
- ---- 1970, Geology and ground-water resources of Wells County, part 3, Ground-water Resources: North Dakota State Water Comm. County Ground Water Studies 12, 57 p.
- Goddard, E. N. and others, 1948, Rock-color chart: National Research Council, 6 p.
- Hem, J. D., 1959, Study and interpretation of the chemical characteristics of natural water: U. S. Geol. Survey Water-Supply Paper 1473, 269 p.
- National Weather Service, 1971, Climatological Data, North Dakota: Annual Summary 1971, V. 80, No. 13.
- Pettijohn, F. J., 1957, Sedimentary rocks: New York, Harper and Brothers, p. 15-51.
- Simpson, H. E., 1929, Geology and ground-water resources of North Dakota: U. S. Geol. Survey Water Supply Paper 598, P. 262-265.
- U. S. Public Health Service, 1962, Public Health Service drinking water standards: U. S. Public Health Service, Pub. No. 956, 61 p.